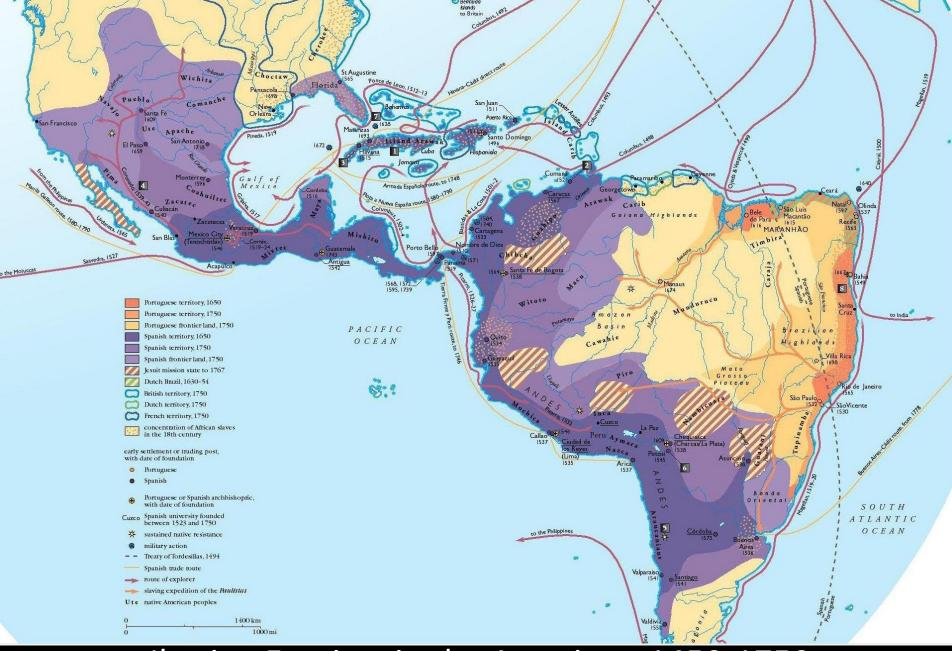
## Contact and Conflict In East Asia, I

21H.009 SPRING 2014



## Iberian Empires in the Americas, 1450-1750

## Value of imported treasure to Spain from the new world:

1511-1520	2,626,000*	
1521-1530	1,407,000	
1531-1540	6,706,000	
1541-1550	12,555,000	(discovery of Potosi (Boliva) in 1545,
1551-1560	21,437,000	discovery of mercury at Huancavelica
1561-1570	30,418,000	in 1563 for the amalgamation process.)
1571-1580	34,990,000	
1581-1590	63,849,000	
1591-1600	83,536,000	

<sup>\*</sup>in ducats

Chinese Population ca. 1650: 268 million, or 1/3 of planet's population

Silver drawn inevitably to China. Silver: Gold ratio ca. 1590s in:

Spain: 14:1

Japan: 10:1

Mughal India: 9:1

Canton: 7:1

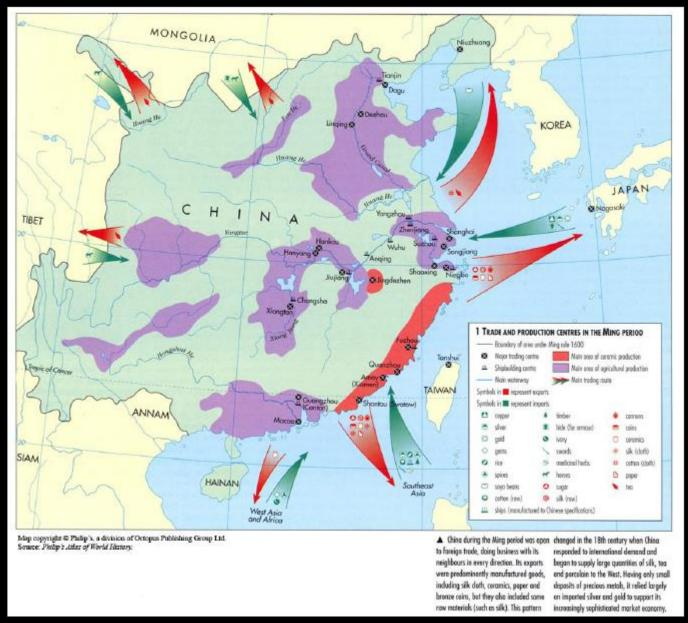
Major Chinese Exports: Major Chinese Imports:

Silk, Porcelain, Tea Silver from Japan, Potosí (Bolivia

Potosí: 160,000 people ca. 1600, drawing crops, cattle, horses, timber, from remainder of Spanish America

Silver smuggled down the east side of the Andes through Buenos Aires used in Atlantic slave trade

## **Ming Dynasty China**



The
First
Global
Economy?

© Octopus Publishing Group. All rights reserved. This content is excluded from our Creative Commons license. For more information, see <a href="http://ocw.mit.edu/help/faq-fair-use/">http://ocw.mit.edu/help/faq-fair-use/</a>.



Jan Vermeer, View of Delft, ca. 1659-60. This image is in public domain.

Jan Vermeer, View of Delft, ca. 1659-60



Jan Vermeer,
Officer & Laughing Girl,
ca. 1657

This image is in public domain.

ALLE DE

Jan Vermeer, The Procuress, ca. 1656

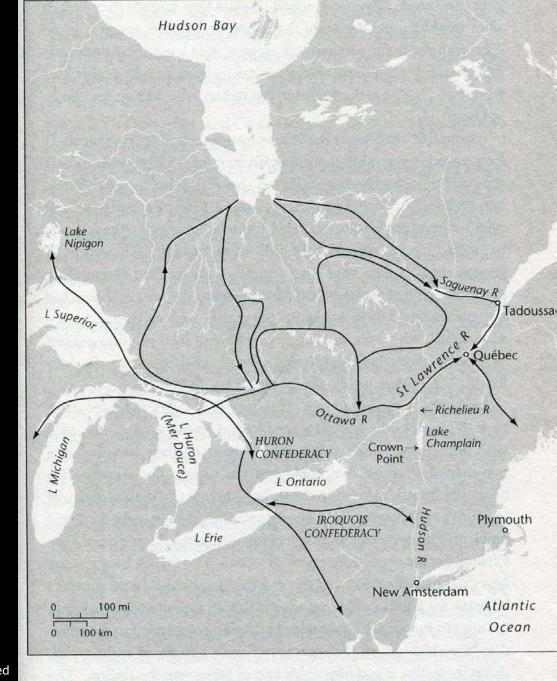
This image is in public domain.



Jan Vermeer, The Art of Painting, ca. 1665-67

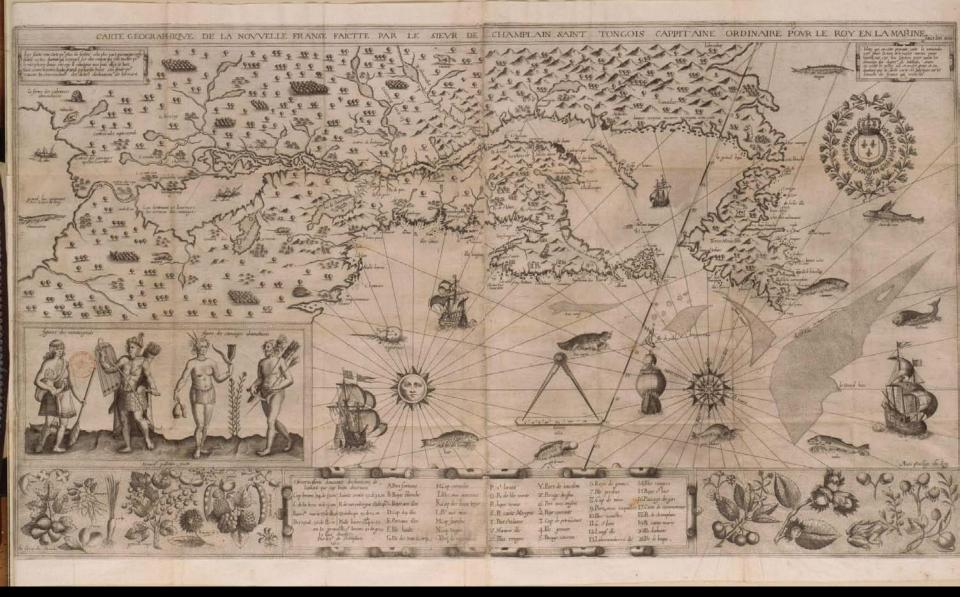
This image is in public domain.

From Timothy Brook, Vermeer's Hat: The Seventeenth Century and the Dawn of the Global World, p. 33



© Bloomsbury Press. All rights reserved. This content is excluded from our Creative Commons license. For more information, see <a href="http://ocw.mit.edu/help/faq-fair-use/">http://ocw.mit.edu/help/faq-fair-use/</a>.


TRADE ROUTES IN THE GREAT LAKES REGION



This image is in public domain.

Samuel Champlain, Carte géographique de la nouvelle France, 1612







Peoples and plants of "New France," from Champlain's 1612 Carte géographique



This image is in public domain.

Champlain firing at Mohawk warriors on the shore of "Lake Champlain," 1609.

MIT OpenCourseWare http://ocw.mit.edu

21H.009 The World: 1400-Present

Spring 2014

For information about citing these materials or our Terms of Use, visit: http://ocw.mit.edu/terms.