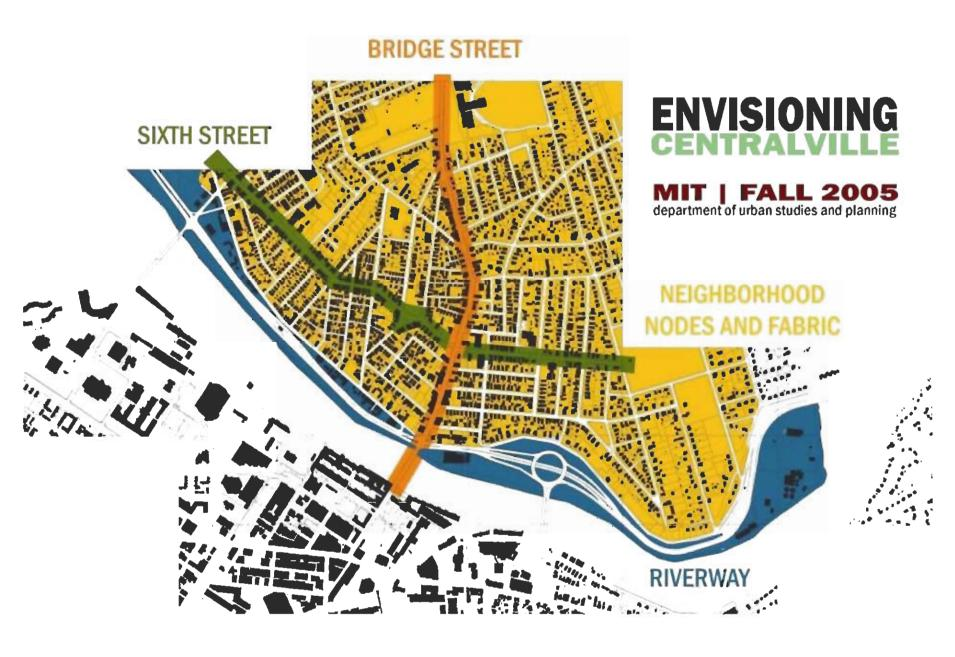
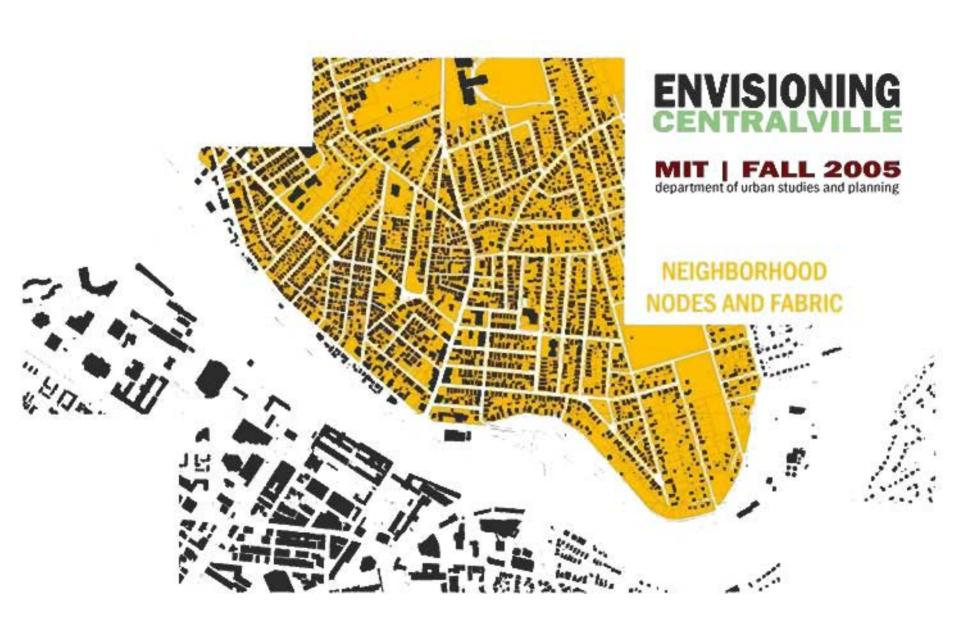
ENVISIONING CENTRALVILLE

MIT | FALL 2005 department of urban studies and planning





Neighborhood Nodes & Fabric





Historic Neighborhood Fabric



Present
City of Lowell GIS



1907 Sanborn Map



Neighborhood districts...





...with a diversity of architectural styles.





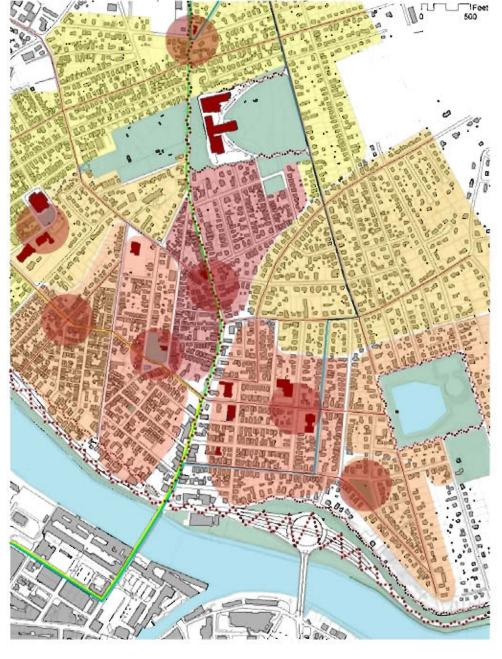




Neighborhood Nodes...

that work!





Neighborhoods

Paths, Edges, Districts, Nodes, Landmarks

What is a District?

- Medium to large areas, usually with both residential and commercial or civic uses
- Centered around a node of activity
- Identifiable by both locals and visitors
- Boundaries can blend with other districts

What is a Node?

- A place of interpersonal activity: commercial, social, recreational
- An intersection of paths or streets
- A place for commerce, education, recreation, worship
- A place that holds a neighborhood together





Moulton Square Node

6th, Hampshire, & Jewett Streets

- Dense Housing
- Homogenous Architecture
- Small Front Yards—No Setbacks
- Few trees
- Chain-linked fences
- Side-walks
- Street & Driveway Parking





Housing around Moulton Square







Varnum School Node

6th & Myrtle Streets

Mix of Single and Multi-Family

Varied Architectural styles

Some trees

Topography Changes- uph

Varnum School

J&M Variety Store

Lowell Health Care Center











Varnum School Node







Gazebo Node

3rd, Durant & Vernon Streets

- Mostly Single-Family homes
- More uniform architectural styles
- Larger homes with driveways
- Many trees, landscaping
- Ample on street parking
- Minimal traffic







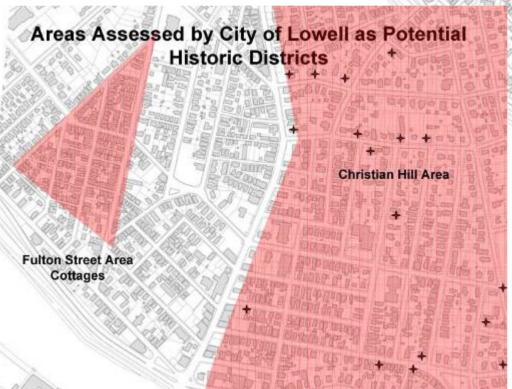




Properties Listed on the National Register of Historic Places

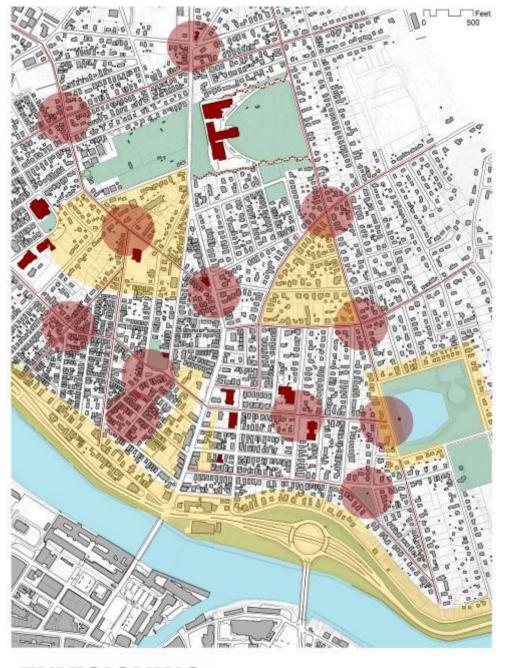


Varnum School
(City of Lowell School Dept









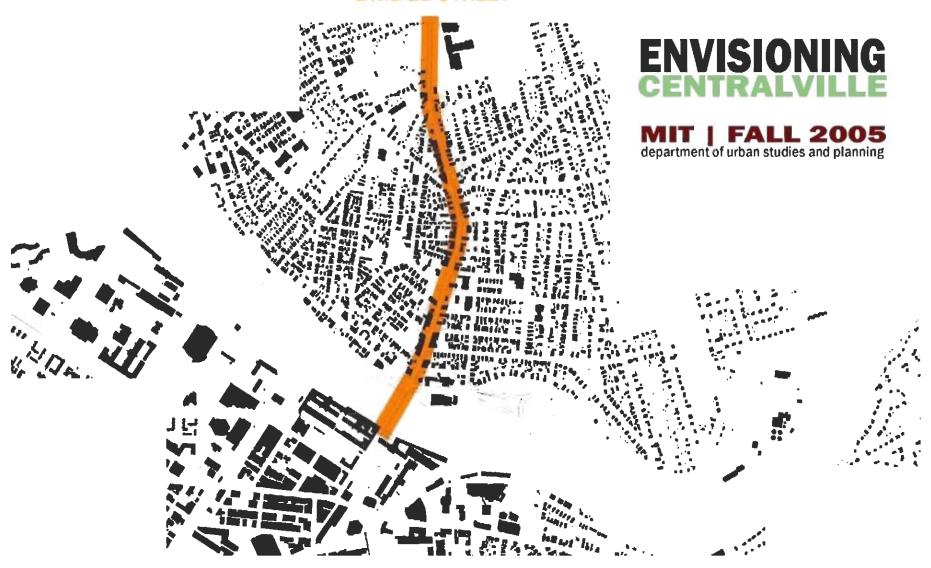
Opportunities and Preliminary Recommendations

- Centralville works!
- Protect what's good & beautiful; celebrate what's worth celebrating
- Encourage neighborhood pride
- Plant Seeds for Change where needed most
 - Attract investment and compatible infill development
- Suggestions—incremental improvements:
 - Tree Plantings
 - Sidewalk Improvements
 - Street furniture
 - Parking
 - Overlay & Historic Districts
 - Remove/alter some barriers





BRIDGE STREET







- identity
- Historical integrity in form types
- Planning for the future guided by history & current character






Traditional Commercial Storefronts

Traditional Homes



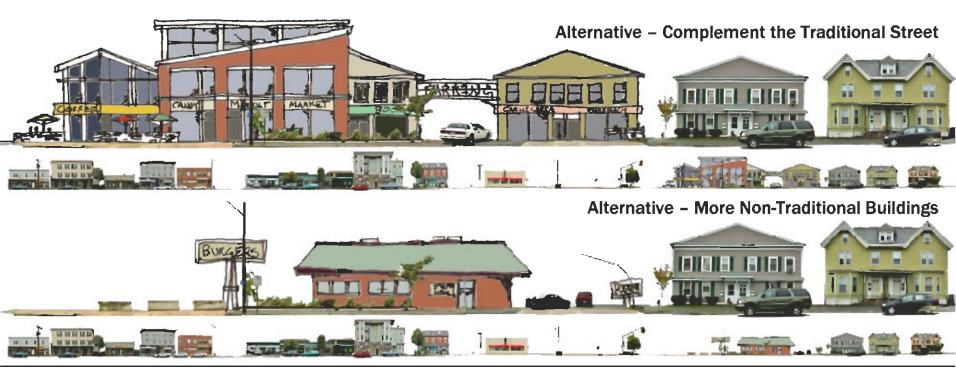


Physical Environment of Lower

Underused Buildings

Bridge Street

choices... character of any new buildings?





Physical Environment of Lower Bridge Street

Other urban design observations

- Coding/zoning can accentuate character
- Signage storefront or free standing?
- Telephone poles
- Community gardens link with landscaping?
- Centralville sign?
- Traffic/pedestrian considerations


























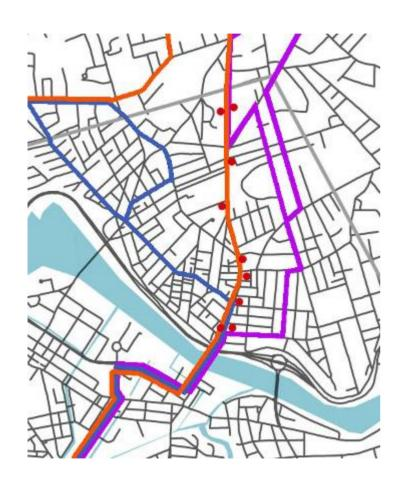






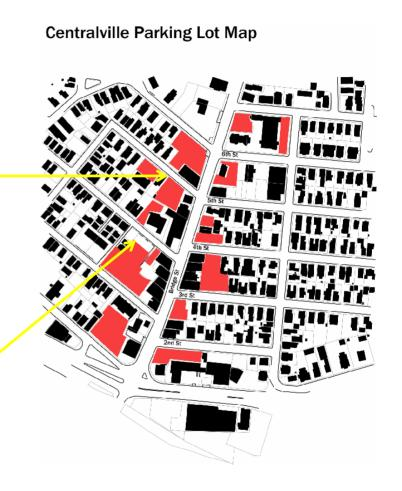








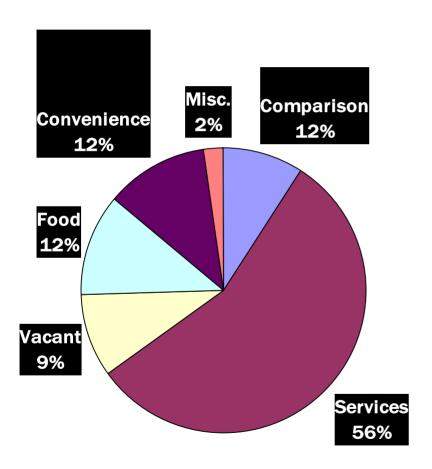




Community Support	22%	78%
Traffic	22%	78%
Cleanliness	33%	67%
Business Mix	12%	88%

















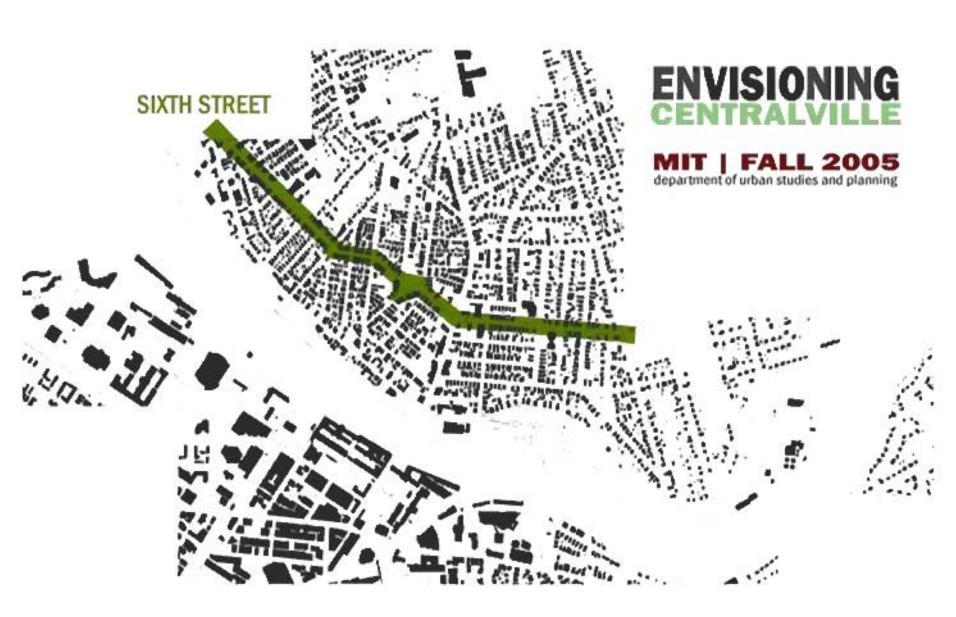
Centralville Parking Lot Map

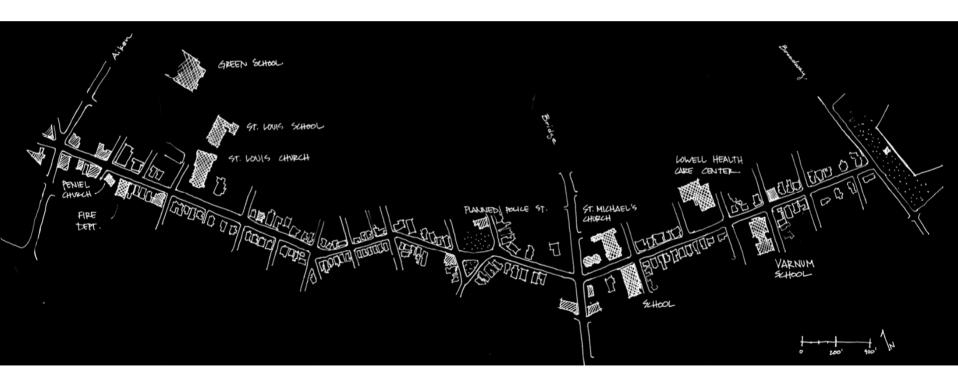
















- 2. Reservoir Park access
- 3. Moulton Square: Next Steps
- 4. Excess road surface at West Street
- 5. Events in open spaces





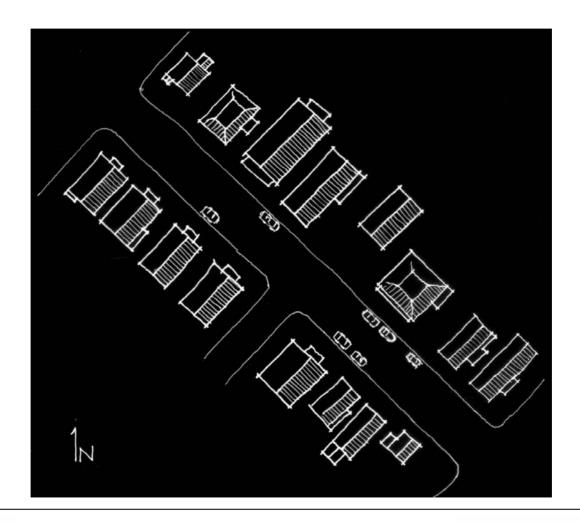




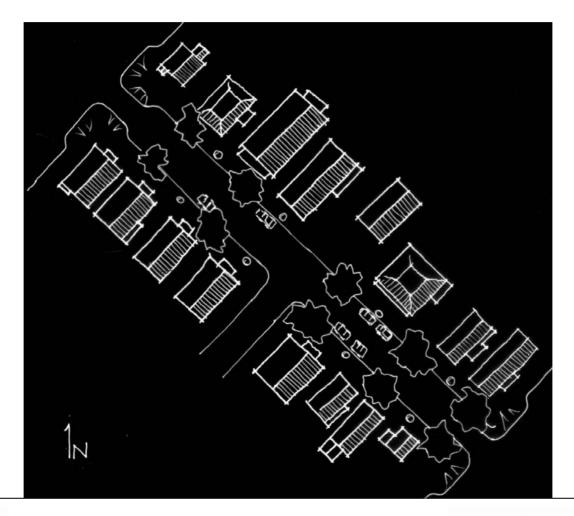




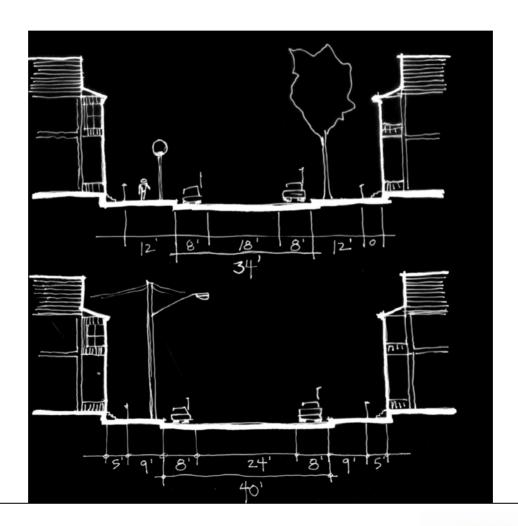








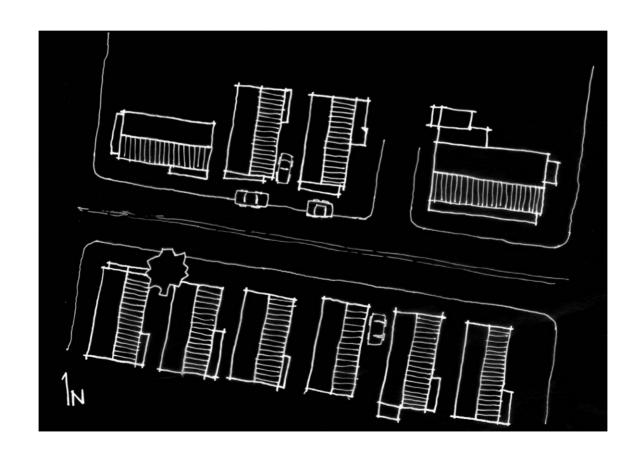




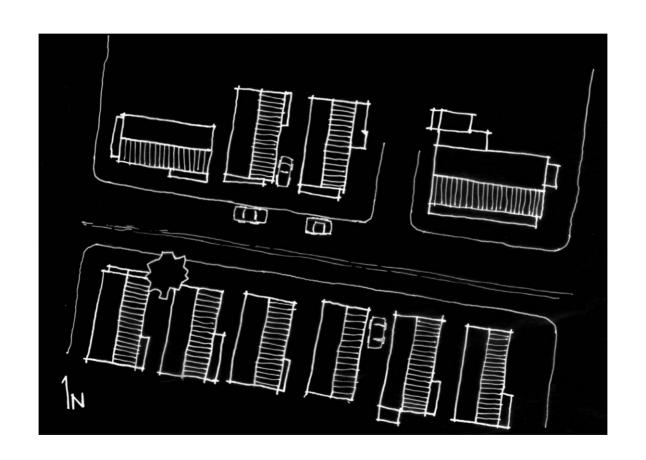




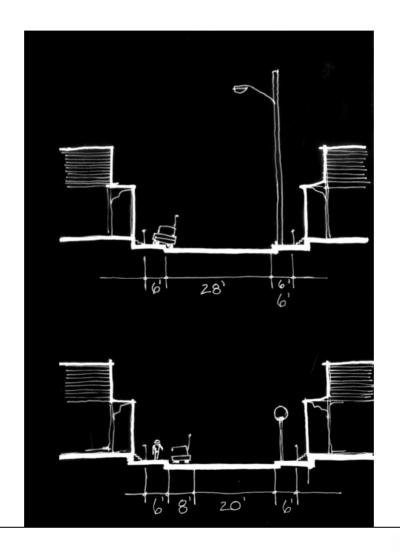












1. Streetscape investments

- 3. Moulton Square: Next Steps
- 4. Excess road surface at West Street
- 5. Events in open spaces





















- 1. Streetscape investments
- 2. Reservoir Park access

- 4. Excess road surface at West Street
- 5. Events in open spaces









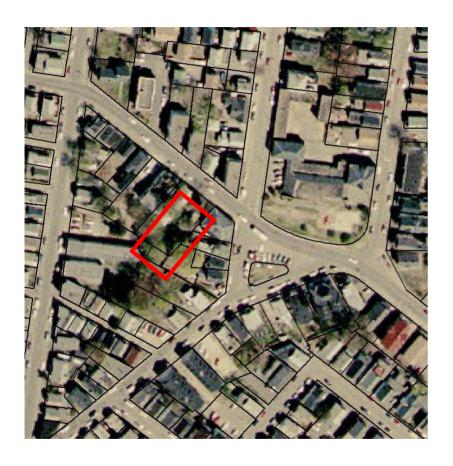
























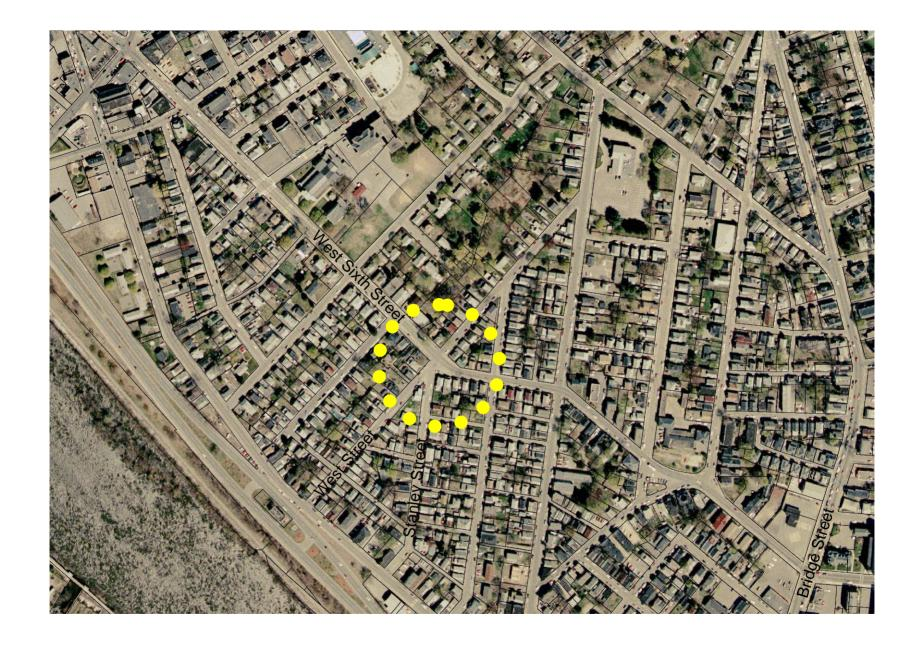


- 1. Streetscape investments
- 2. Reservoir Park access
- 3. Moulton Square: Next Steps

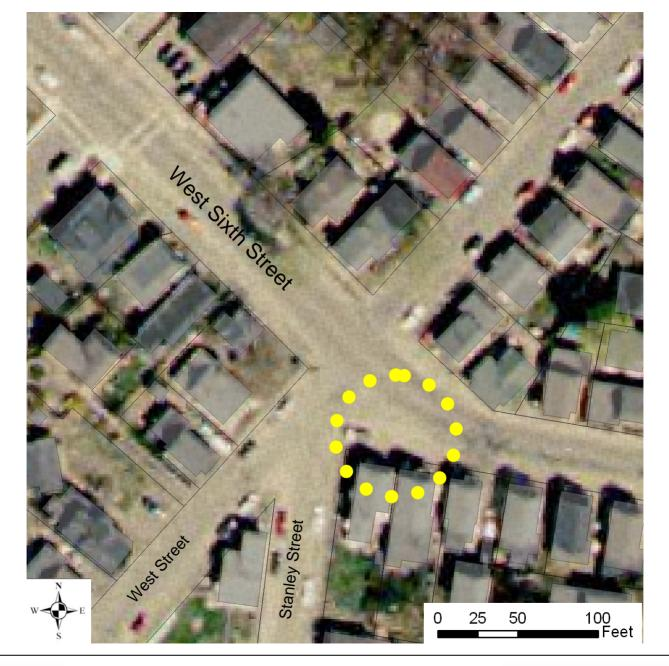
5. Events in open spaces

SIXTH STREET


















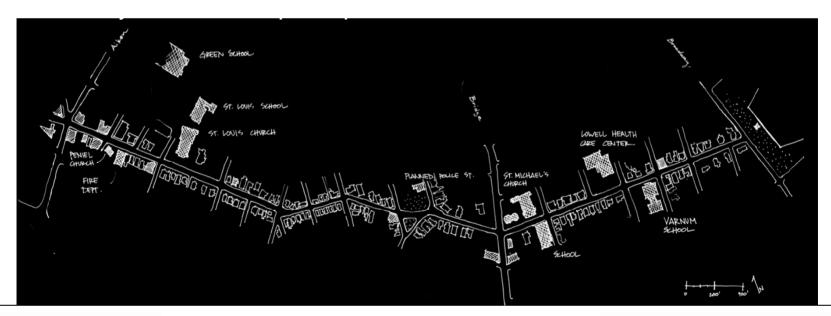
- 1. Streetscape investments
- 2. Reservoir Park access
- 3. Moulton Square: Next Steps
- 4. Excess road surface at West Street

St. Louis Catholic Church





















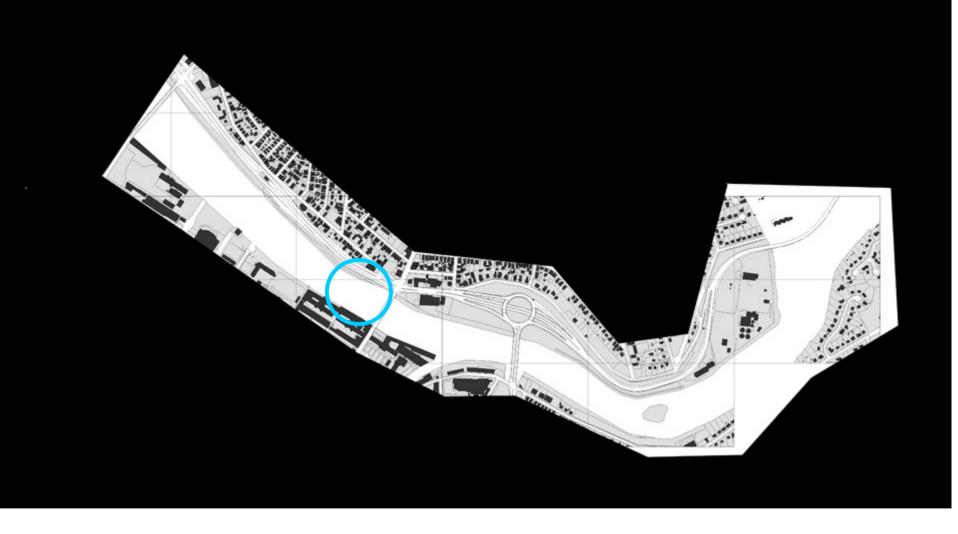






RIVER



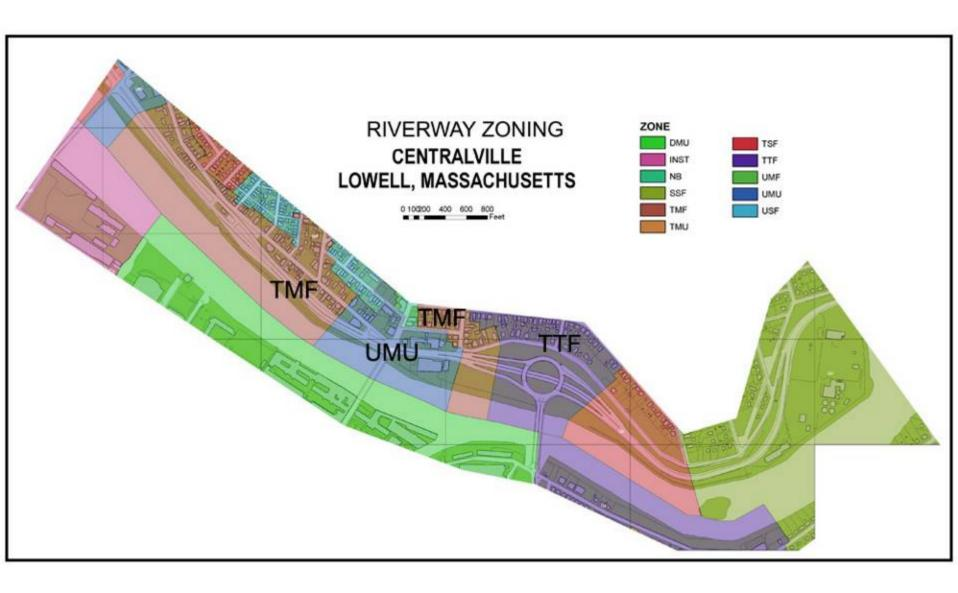


TO SLICE UP VARNUM PARK Photo by Slater. THE NEW SUN BUILDING Shaker a comment using a straight

RIVER





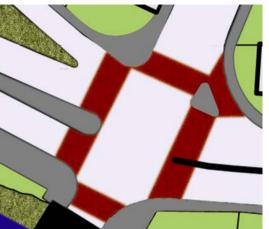


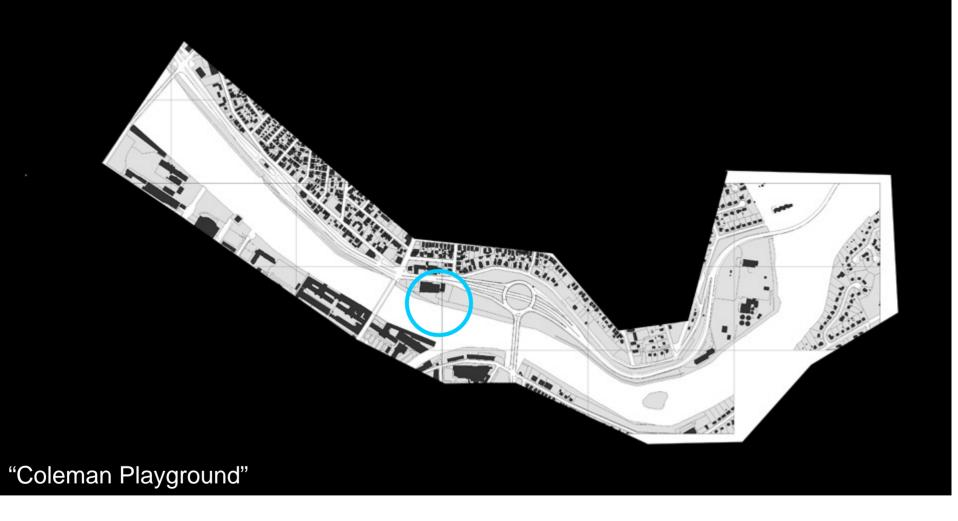




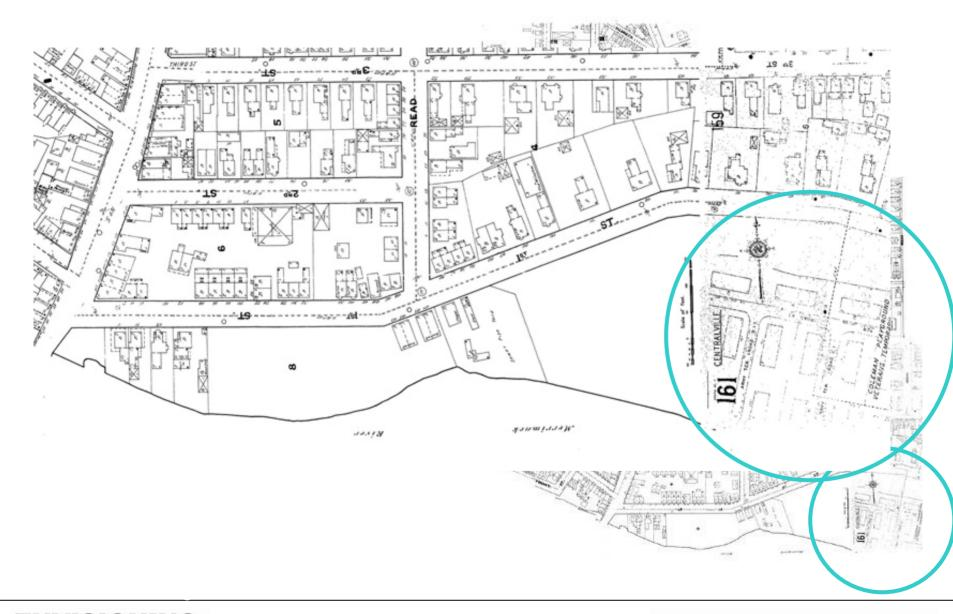














MIT | FALL 2005 department of urban studies and planning













ENVISIONING CENTRALVILLE

THANK YOU FOR YOUR ATTENTION.