

Figure 5 in Ranganathan, A., Kaess, M., & Dellaert, F. (2007). "Loopy SAM". Proceedings of the 20th International Joint Conference on Artificial Intelligence (IJCAI), 6-12 January 2007, 2191-2196. © IJCAI. All rights reserved. This content is excluded from our Creative Commons license. For more information, see https://ocw.mit.edu/help/fag-fair-use/

16.485: VNAV - Visual Navigation for Autonomous Vehicles

Luca Carlone

Lecture 23: SLAM I - Formulations and Sparsity





Today

Simultaneous Localization and Mapping

- "Holy grail of mobile robotics"
- Over 30 years of robotic research

H. Durrant-Whyte and T. Bailey, "Simultaneous localization and mapping: part I," in IEEE Robotics & Automation Magazine, vol. 13, no. 2, pp. 99-110, June 2006, doi: 10.1109/MRA.2006.1638022. © IEEE. use/All rights reserved. This content is excluded from our Creative Commons license. For more information, see https://ocw.mit.edu/help/faq-fair-use/

Simultaneous Localisation and Mapping (SLAM): Part I The Essential Algorithms

Hugh Durrant-Whyte, Fellow, IEEE, and Tim Bailey

Abstract—This tutorial provides an introduction to Simultaneous Localisation and Mapping (SLAM) and the extensive research on SLAM that has been undertaken over the past decade. SLAM is the process by which a mobile robot can build a map of an environment and at the same time use this map to compute it's own location. The past decade has seen rapid and exciting progress in solving the SLAM problem together with many compelling implementations of SLAM methods. Part I of this tutorial (this paper), describes the probabilistic form of the SLAM problem, essential solution methods and significant implementations. Part I of this tutorial will be concerned with recent advances in computational methods and new formulations of the SLAM

this tutorial. Section V describes a number of important real-world implementations of SLAM and also highlights implementations where the sensor data and software are freely down-loadable for other researchers to study. Part II of this tutorial describes major issues in computation, convergence and data association in SLAM. These are subjects that have been the main focus of the SLAM research community over the past five years. C. Cadena et al., "Past, Present, and Future of Simultaneous Localization and Mapping: Toward the Robust-Perception Age," in IEEE Transactions on Robotics, vol. 32, no. 6, pp. 1309-1332, Dec. 2016, doi: 10.1109/TRO.2016.2624754. © IEEE. All rights reserved. This content is excluded from our Creative Commons license. For more information, see https://ocw.mit.edu/help/faq-fair-

Past, Present, and Future of Simultaneous Localization And Mapping: Towards the Robust-Perception Age

Cesar Cadena, Luca Carlone, Henry Carrillo, Yasir Latif, Davide Scaramuzza, José Neira, Ian Reid, John J. Leonard

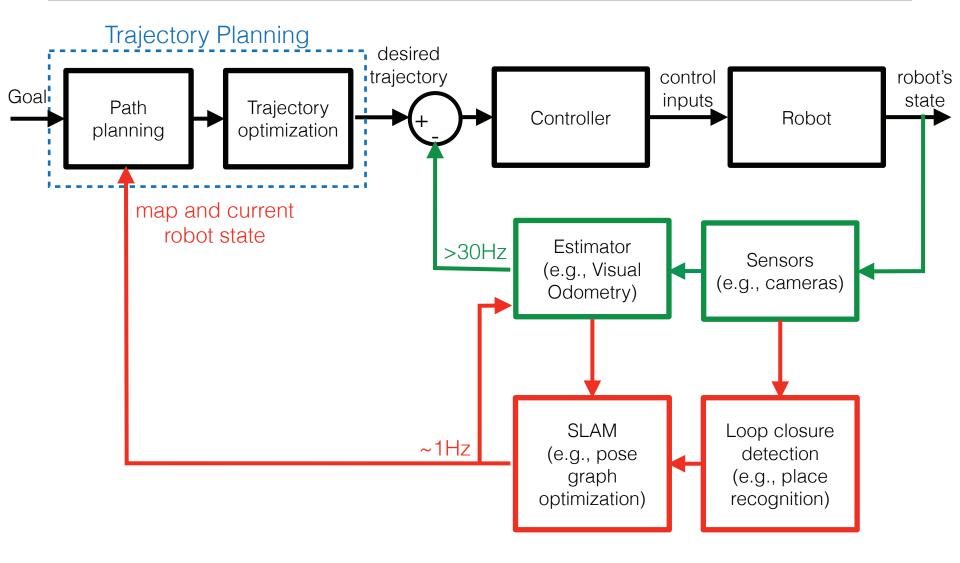
Abstract—Simultaneous Localization And Mapping (SLAM) consists in the concurrent construction of a model of the environment (the map), and the estimation of the state of the robot moving within it. The SLAM community has made astonishing progress over the last 30 years, enabling large-scale real-world applications, and witnessing a steady transition of this technology

I. INTRODUCTION

S LAM comprises the simultaneous estimation of the state of a robot equipped with on-board sensors, and the construction of a model (the *map*) of the environment that the

"The genesis of the probabilistic SLAM problem occurred at the 1986 IEEE Robotics and Automation Conference held in San Francisco. This was a time when probabilistic methods were only just beginning to be introduced into both robotics and Al. A number of researchers had been looking at applying estimation-theoretic methods to mapping and localisation problems; these included Peter Cheeseman, Jim Crowley, and Hugh Durrant-Whyte. Over the course of the conference many paper table cloths and napkins were filled with long discussions about consistent mapping. Along the way, Raja Chatila, Oliver Faugeras, Randal Smith and others also made useful contributions to the conversation."

Big Picture



"Map": Environment Representations

Sparse:

- Landmark-based
- No explicit representation (pose graph)
- Geometric primitives


Dense:

- Point clouds
- 2D/3D occupancy grids
- 3D meshes



courtesy of Ranganathan et al.

Figure 5 in Ranganathan, A., Kaess, M., & Dellaert, F. (2007). "Loopy SAM". Proceedings of the 20th International Joint Conference on Artificial Intelligence (IJCAI), 6-12 January 2007, 2191-2196. © IJCAI. All rights reserved. This content is excluded from our Creative Commons license. For more information, see https://ocw.mit.edu/help/faq-fair-use/



courtesy of Nicholson et al.

© source unknown. All rights reserved. This content is excluded from our Creative Commons license. For more information, see https://ocw.mit.edu/help/fag-fair-use/



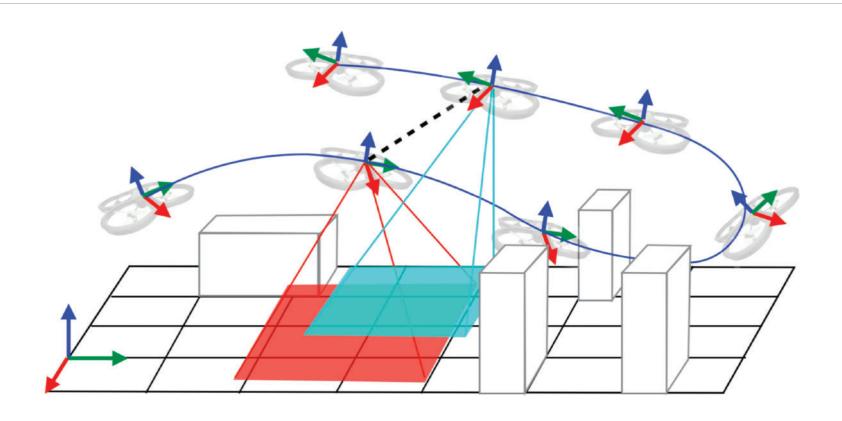
courtesy of Sameer Agarwal

© source unknown. All rights reserved. This content is excluded from our Creative Commons license. For more information, see https://ocw.mit.edu/help/faq-fair-use/



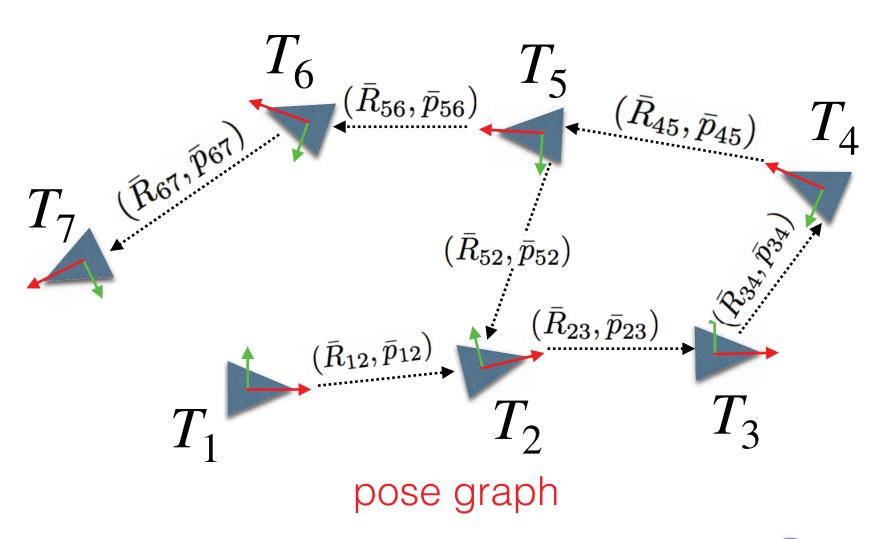


Pose Graph Optimization



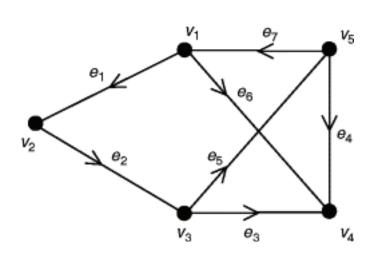
- Measurements: odometry + loop closures (i.e., relative pose measurements between non-consecutive poses obtained via place recognition & 2-view geometry, or similar)
- Variables: robot poses

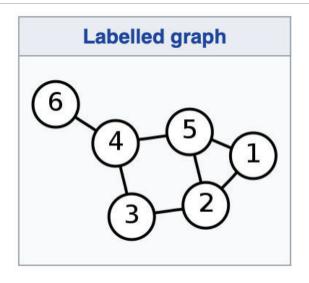
Graphical representation of pose graph optimization





Graphical representation of pose graph optimization





Incidence Matrix

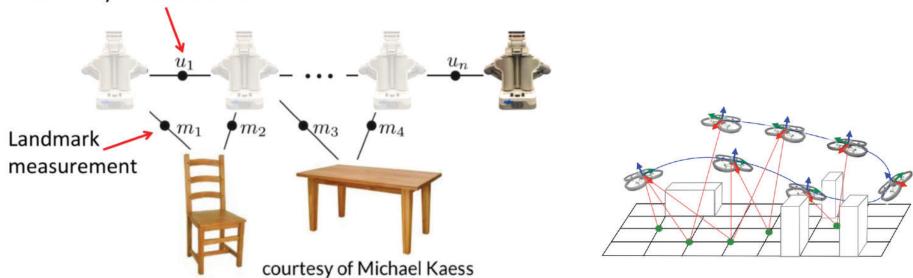
Laplacian matrix						
	2	-1	0	0	-1	0 \
-	-1	3	-1	0	-1	0
	0	-1	2	-1	0	0
	0	0	-1	3	-1	-1
-	-1	-1	0	-1	3	0
	0	0	0	-1	0	1/



Landmark-based SLAM

- ▶ Sequence of robot (camera) poses $\mathbf{T}_1, \mathbf{T}_2, \dots, \mathbf{T}_t \in SE(d)$
- ▶ Robot measures the relative pose between T_i and T_{i+1} (odometry)
- ▶ Robot measures the environment (e.g., point landmarks $\mathbf{p}_i \in \mathbb{R}^d$)

Odometry measurement

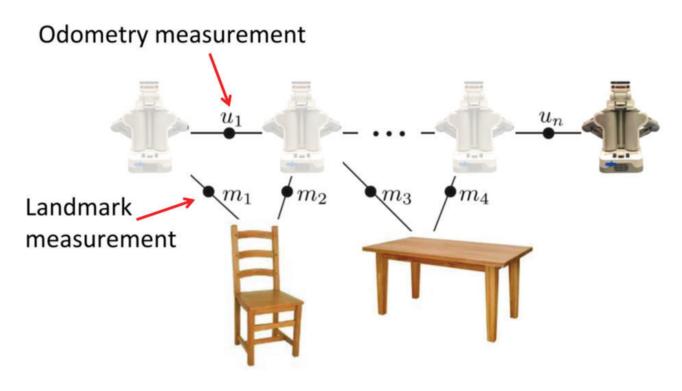


© Michael Kaess. All rights reserved. This content is excluded from our Creative Commons license. For more information, see https://ocw.mit.edu/help/faq-fair-use/

- Measurements: odometry + measurements of (projection, range, position, or others) of external landmarks
- Variables: robot poses and landmark positions



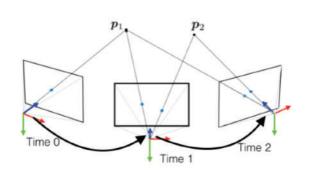
Graphical representation of landmark-based SLAM

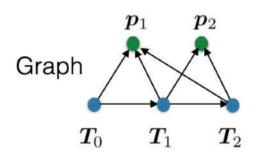


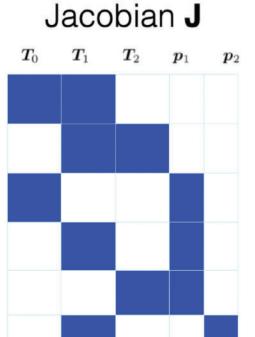
© Michael Kaess. All rights reserved. This content is excluded from our Creative Commons license. For more information, see https://ocw.mit.edu/help/faq-fair-use/

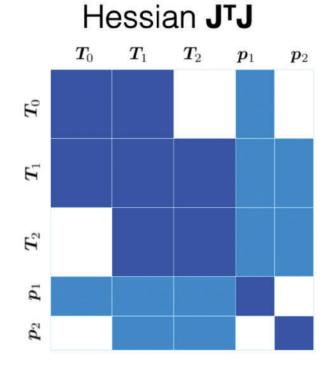
- Each variable (robot pose, landmark position/pose) is a node in the graph
- Each (usually) pairwise measurement denotes an edge between the corresponding two variables (nodes)

Graphical representation of landmark-based SLAM



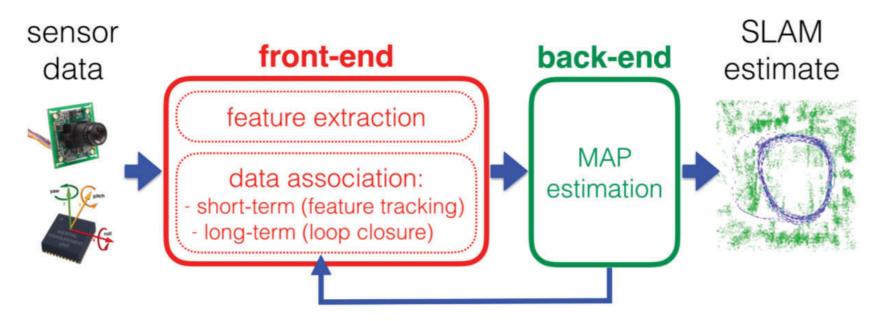








Some terminology



MAP is maximum a posteriori estimation (MLE if no prior is available ["uninformative" prior])

courtesy of Cadena et al.



MIT OpenCourseWare https://ocw.mit.edu/

16.485 Visual Navigation for Autonomous Vehicles (VNAV) Fall 2020

For information about citing these materials or our Terms of Use, visit: https://ocw.mit.edu/terms.